UMATILLA COUNTY PUBLIC WORKS DEPARTMENT

LEGALIZATION OF A PORTION OF STOCK DRIVE ROAD, ALSO KNOWN AS DELWOOD PLACE

COUNTY ROAD NO. 1388

ROAD REPORT 12/3/2014

TABLE OF CONTENTS

DESCRIPTION	PAGE NO.
REPORT	1,2
VICINITY MAP	3
CITY LIMITS MAP	4
AERIAL VIEW	5
FIELD NOTES & PLAT, OLD ROAD 617	6,7
FIELD NOTES, PLAT, & FINAL ORDER, OLD ROAD 672	8-11
1953 MOLTKE'S ADDITION VACATION ORDER	15-18
DEEDS & FINAL ORDER, OLD ROAD 908A	16-20
2009 DEED, HATLEY TO UMATILLA COUNTY	21-24
2009 VACATION ORDER	25-28
2009 REALIGNMENT DRAWING	29
2014 LEGALIZATION SURVEY	30-33
GROUND VIEW PHOTOGRAPHS	34-41

STOCK DRIVE ROAD (DELWOOD PLACE) LEGALIZATION REPORT

GENERAL

The portion of Delwood Place and Stock Drive Road, County Road No. 1388, that was surveyed in anticipation of this legalization is located within the city limits and urban growth boundary of the City of Pilot Rock between Northwest Cedar Street (formerly County Road No. 1386, Circle Road) and the ¼ corner common to Sections 8 and 17, Township 1 South, Range 32 E.W.M.

HISTORY

In 1909 Road 672 was established at a width of 60 feet. It began at a point in the center of Road 617, ran northwest approximately 660 feet, then southwest approximately 500 feet to the northwest corner of what is now Moltke's Addition. The road then continued west along the section line "as near as practical" for several miles. The portions of Roads 617 and 672 within Moltke's Addition were vacated in 1953.

In 1934, a 60-foot right of way was deeded to Umatilla County for a public road by Mrs. J. M. Royer and Henry and Margaret Schultz. The deeds were accepted by the County Court and the road was numbered 908A. It began near the point where Road 672 changed from a northwesterly direction to a southwesterly direction and ran westerly through a series of curves and tangents to a point near the ¼ corner common to Sections 8 and 17. In 2009, the majority of the road west of the north – south centerline of the Southeast ¼ of Section 8 was vacated and deeds were obtained for a new road that has not yet been constructed.

A visual summary of where Roads 617, 672, and 908A lie in relation to the current traveled road and the road deeded to the County in 2009 can be seen on Sheet 4 of the survey done for this legalization.

<u>ISSUE</u>

As can also be seen on Sheet 4 of the survey, the actual location of the traveled road varies from its legally described location. Because future improvements to the road and utility installations are anticipated, the right of way location needs to be established.

IMPACTS TO UTILITIES AND PROPERTY OWNERS

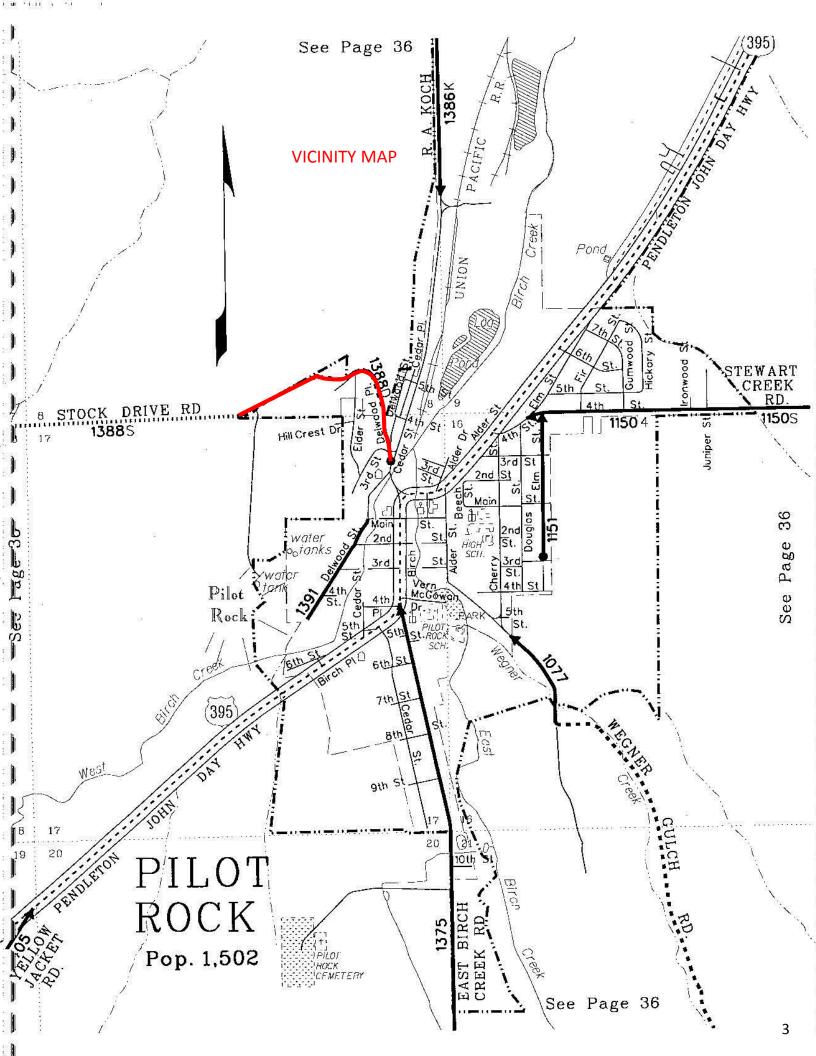
Legalizing the road as shown on the attached survey map and as described in the final order will have no foreseen adverse impacts to utilities or adjacent property owners. Property owners south of the "new" alignment where the road has not yet been built are aware of what is happening in this area.

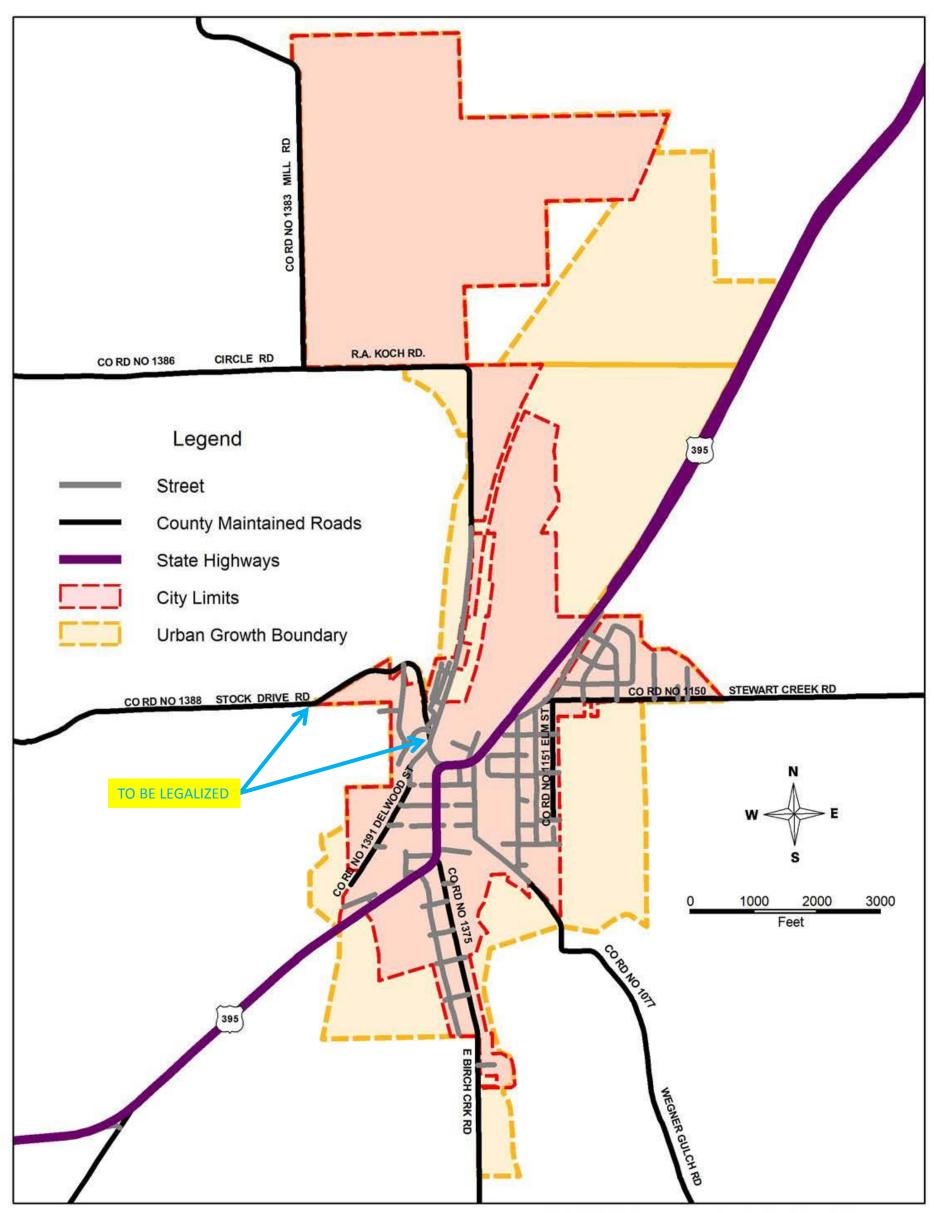
STATUTES

ORS 368.01(3) provides for a county governing body to initiate proceedings to legalize a road if the road as traveled and used for 10 years or more does not conform to the location of a road described in the county records. ORS 368.201(2)(a) provides for a county governing body to initiate proceedings to legalize a road if its location cannot be accurately determined due to numerous alterations of the road.

RECOMMENDATION

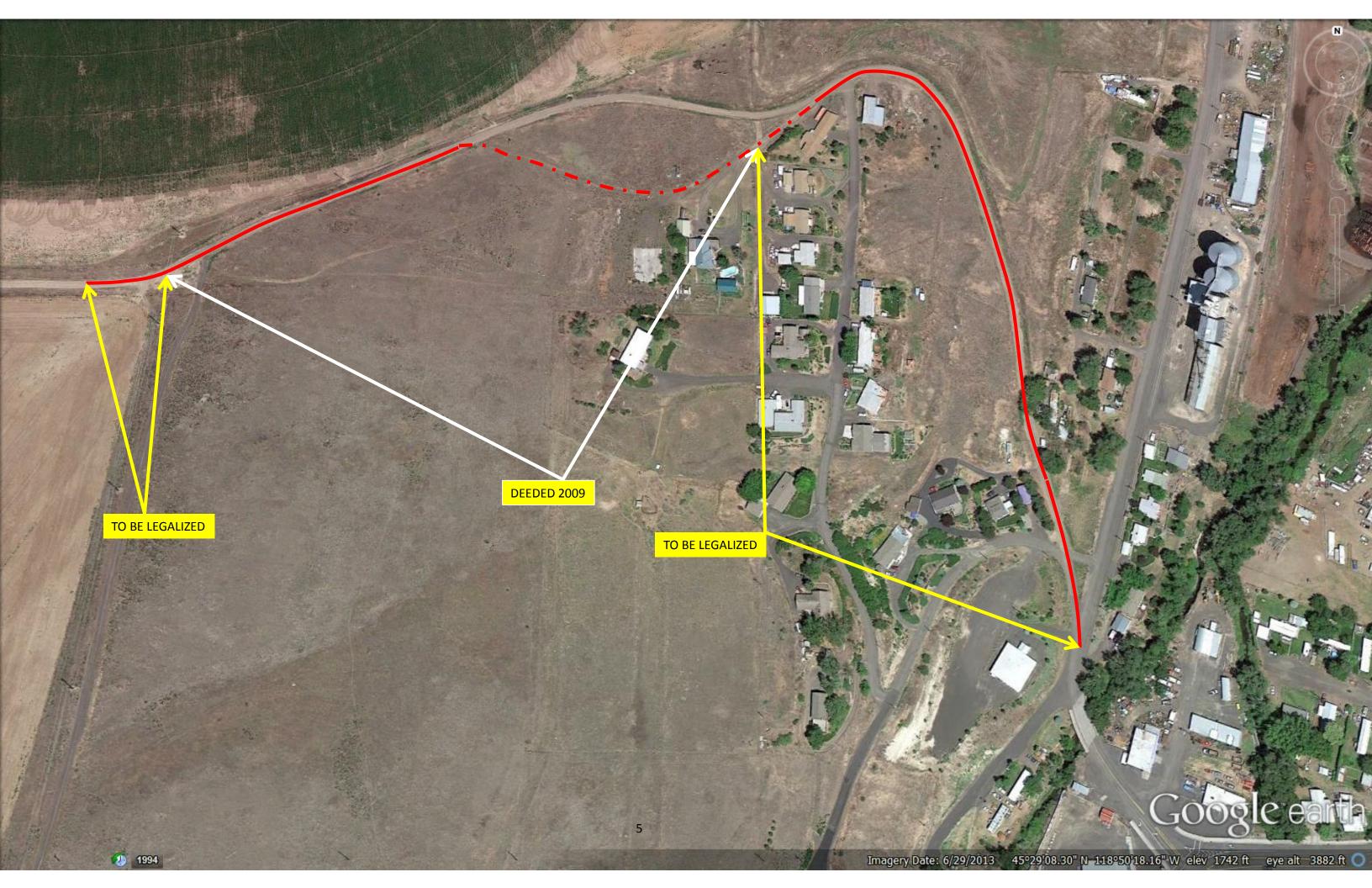
The Public Works Department recommends that the road be legalized in the location and at the widths shown on the road survey and as described in the final order. Descriptions on the final order will include Units "A", "B", and "C". Units "A" and "C" are the portions being legalized; Unit "B" describes the portion already deeded in 2009 with minor differences in distances and bearings in order to reflect field measurements made for this legalization survey.





CITY OF PILOT ROCK, OREGON

MAP DISCLAIMER: No warranty is made by Umatilla County as to the accuracy, reliability or completeness of this data. Map should be used for reference purposes only. Not for legal use. Created by J. Alford, Umatilla County Planning Department Date: 11/19/13
y:workspace/planning/projects/CountyRoadMaps/UkiahCounty_roads.gws



Field Notes of Hand No.617 in 1/8 16 32 5 wm

Commencing at a grint 30 W of NW Con Alk Nos Pelos bus Set Stone 16 4 10 48 30 W of Mittal Donnt Marker 16.617 Hence N 806 5.28 3.18.18 N 27° E 225 7,53 AI 1635-1079 AZ N20° € 920 25,55 1686.30 13 " N/2° E 820 3375 A4 N80 £ 330 3705-A 5-N7° E 1352 5057 A 6 · North 29.43 80.00 1 mile Set Hone 19 +8 47 for : 123.38 I mie Port Marked 1. M. North 16.15 to NG Caleos J186328 A7 5570 B.T. at NWCM 16 " West 3955 N8 hu f leas 218 6328 mm Ad-port-40' NE Morried 16.J. NO. 617 I hereto certify that the forgoing are correctfilla Notes of Model No 617 as Surreyed by The on Ho 9th day of april 1907 John W 16 in well County Sweeper for Amatilla County Origin

1385

617

Plat of Road No. 617

T. I.S. R. 32, E. W. NT.

	T. 1, S. R. 32	, E, W.	78(,	
Sec. s			Sec	4
	R T No 617	Track of the state		
Sec	8	1 NI.	Sec	9
-		147		
S. a.	No 6	17		
Sec	17		True Mer.	e 25 ch: 1"

FIELD NOTES OF ROAD No. 672.

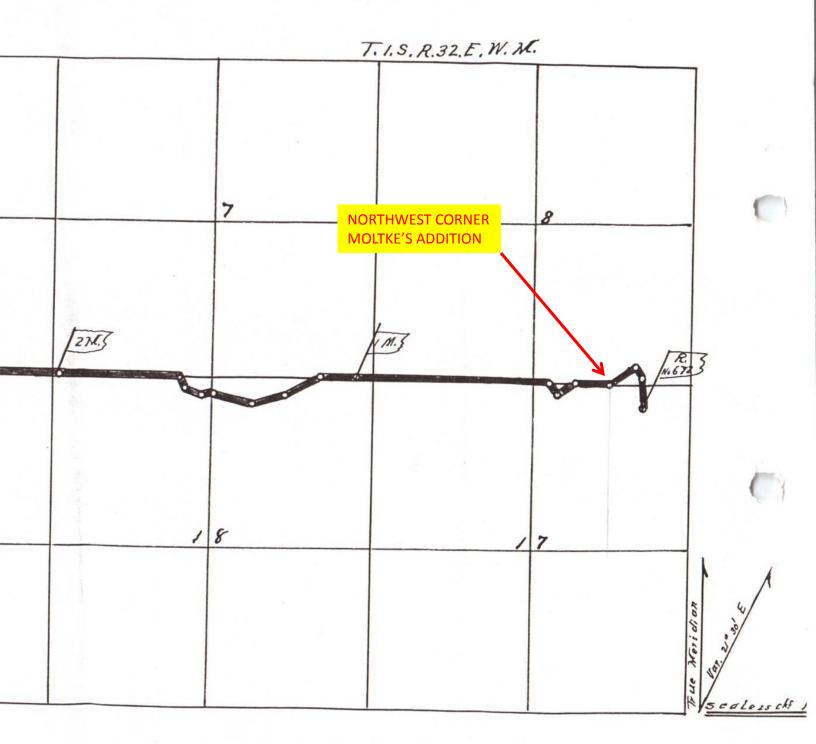
Commencing at a point in the NE% of NE% Sec 17 T 1 S R 32 E W M:

N 38 degs E 200 feet dist from A No. 2 of Road No. 617 Set post N 25 deg E 40' from initial point marked R. 672

Thence	N 3 deg W N 32 W S 56 W West S 57 W N 25 W	8.00 chains 2.06 7.75 8.00 5 75 3 50 44 94	distance 10.06 17 81 25 81 31 56 34 06 80 00 set pos to left	1 2 3 4 5 6 t 30'
n n n n n n n n n n n n n n n n n n n	W S 60-30 W S 74 W S 77-30 W S 86-30 W N 171-15 W N 32-45 W West left marked 2 H	9 50 10 25 7 25 10 75 2 46 5 60 4 50 29 42	19 75 27 27 38 02 40 78 46 08 50 58 80 00 set pos	7 8 9 10 12 13 t 50'
Thence Thence Thence Thence Thence Thence	west 8000 -80 00 west 80 00 - 80 0 west 80.00 80.0 west 29.50, A 14 N67 W west S 63 W West	set post 30' to th 00 set post 30' to 00 set post 30' to 4 12 00 8 50 10 50 19 50	the left marked 3 left marked 4 left marked 5 M	14 4 II
Thence to the The wes	vest right marked 7 M st R 31 E W M, post n hereby certify th		80 00 set pos SW corner of Sec ield Notes of Mos	t 50' 8

John W. Kimbrell, County surveyor for Umatilla county, Oregon

Plat of Road No. 672



IN THE COURTY COURT OF THE STATE OF ORECON FOR UMATILLA COUNTY.

In the Matter of Opening County Road No. 672 Petitioned for by Thomas Jaques et al.

Now on this day this matter coming on regularly to be heard upon the report of the board of county road viewers heretofore instructed at the June 1909 term of this court to view, survey, stake and lay out and report upon said proposed road No. 672 commencing at a point in the NE $\frac{1}{4}$ of the NE $\frac{1}{4}$ sec 17 Tp 1 S R 32 E W M north 38 degress east 200 feet distant from Angle No. 2 of of County road No. 617 thence in a northwesterly and a southwesterly direction on the most practical route to the NN corner of the NE2 of the NE1 said section 17, thence west along section line as near as practicable between sections 8 and 17. 7 and 18. Tp 1 S R 32 E W M and section 12 and 13, 11 and 14. 10 and 15. 9 and 16. 8 and 17. Tp 1 S R 31 E W M, to intersect county road No. 646 at NW corner of section 17 Tp 1 S R 31 E W M. and to be 60 feet wide as a county road for final hearing, the same having been publicly road on two different days of the same term of court to-wit: Having been publicly read the first time on July 8, 1909, and publicly road the second time on July 10, 1909, and the said board of county road viewers having reported favorably and recommended that said road be established and declared apublic highway of Umatilla county, and the plat and field notes being on file and certified to by the surveyor appointed to survey the same;

And the court being of the opinion that said road is not of sufficient improtance to the public to cause the damages as

assessed by said report of county road viewwers to be paid by the county;

It is now therefore ordered that said report of the county road viewers be accepted, and that the plat and field notes be recorded in the records of plats and field notes of Umatilla county, Oregon; that the petitioners for said road pay the damages and the whole thereof as assessed by said board of county road viewers, as follows: D. Belts, \$228; E R Belts, \$45.60; M. F. Hamilton, \$22.80; L Anderson, \$228; Cumningham Sheep & Land Company, \$228; Ruggs Brothers, \$182. 40; and the road master of Umatilla county be and he is hereby ordered to open said road when the said petitioners have paid or caused to be paid the damages as hereinbefore enumerated, and not otherwise. Date this 10th day of July, 1909.

Sounty Jud

H. B. Lee, County Com
Horace Walker, County Com

BEFORE THE COUNTY COURT OF UMATILLA COUNTY, OREGON

In the matter of vacating a part of County Road)
No. 161 in Section 8 and the N. E. 1 of Section)
17. Also all that portion of County Road No. 672)
and all that portion of County Road No. 617, and)
all those portions of any and all County Roads)
or public roads situated upon, across or over)
that tract of land conveyed by Town of Pilot)
Rock, a municipal corporation, to A. W. Moltke)
by Deed recorded in Book 199, Page 252 of the)
Deed Records of Umatilla County, Oregon, all in)
Township 1 South, Range 32, E.W.M.

ORDER OF VACATION

BE IT REMEMBERED that at a regular session of the County Court of Umatilla
County held in the Court room of said Court in Umatilla County Court House at
Pendleton, Oregon, on the 4+1 day of may, 1953, at 10:00
A.M., present: James H. Sturgis, County Judge, and J. B. Olinger and Claude
Meyers, County Commissioners, the following proceedings were had:
On motion of
the following preambles and order were unanimously adopted:
WHEREAS, by resolution and order unanimously adopted on the 26th day of
March , 1953, and duly entered in the Journal of this Court,
it was declared that proceedings to vacate those parts of County Roads No. 161,
672 and 617 hereinafter described and those portions, if any, of any and all
County roads or public roads upon, across or over the tract of land described in
the Deed to A. W. Moltke hereinafter referred to, would be undertaken, and said
proceedings were instituted and the County Surveyor was notified of said proceed-
ings and was ordered and directed to examine said parts of said County Roads No.
161, 672 and 617 and of those portions, if any, of any and all County Roads or
public roads upon, across or over said described tract of land and on the 30th
day of, 1953, made his report in writing thereon as re-
quired by law, and filed said report with the County Clerk of Umatilla County;
and
WHEREAS, on the 30th day of March , 1953, this Court
made and entered its order for hearing on said report of the County Surveyor
and on the resolution and any objections to the vacation of said parts of

One-Order of Vacation

County Roads No. 161, 672 and 617, and to the vacation of those portions, if any, of any and all county roads or public roads situated upon, across or over the tract of land described in the Deed to A. W. Moltke hereinafter referred to, to be held in the Court room of this Court in the Umatilla County Court House in Pendleton, Oregon, on the <a href="https://linear.com/li

WHEREAS, notice of said hearing was duly given as provided by law, by posting said notice at the place of holding County Court and also at three public places in the vicinity of said road, on the <u>3rd</u> day of <u>April</u>, 1953, which was more than thirty days before the day set for said hearing; and proof that such notice has been given was made by Affidavit of the County Surveyor, now on file herein; and

WHEREAS, pursuant to said order and notice this matter came on duly to be heard by the County Court of Umatilla County in the court room of said Court in the Umatilla County Court House at Pendleton, Oregon, on the Lith day of May, 1953, at the hour of 10:00 A.M., at which time and place the said report of the County Surveyor was duly heard and considered and no objection was made by any person to the vacating of said parts of County Roads No. 161, 672 and 617; and of those portions, if any, of any and all county roads or public roads upon, across or over said described tract of land in the Deed to A. W. Moltke hereinafter referred to; and

WHEREAS, it appears to this Court that said parts of county roads are not now in use by the public, and that they will not be useful as parts of the general road system, and it further appears that the public will be benefited by the vacation thereof; and the Court being fully advised in the premises;

IT IS HEREBY ORDERED that the following described parts of County Roads
No. 161, 672 and 617 situated upon the tract of land next hereinafter described
and those portions, if any, of any and all county roads or public roads

Two-Order of Vacation

situated upon, across or over the tract of land described in the Deed to A. W. Moltke, more particularly described as follows:

That part of County Road No. 161, beginning 2673.8 feet West of the Northeast corner of Section 8, Township 1 South, Range 32, E.W.M., running thence South 70-West 330 feet; thence South 2970 feet; thence South 16° East a distance of 1782 feet; thence South 21° West 528 feet; thence East 1200 feet, more or less, to the point of intersection with County Road No. 617.

Also all that portion of County Road No. 672 and all that portion of County Road No. 617, and all those portions of any and all County Roads or public roads situated upon, across or over a tract of land conveyed by Town of Pilot Rock, a municipal corporation, to A. W. Moltke by Deed recorded in Book 199, Page 252 of the Deed Records of Umatilla County, Oregon, said tract of land being more particularly described as follows, to-wit:

Beginning at the Northwest corner of the Northeast Quarter of the Northeast Quarter of Section 17, Township 1 South, Range 32, East of the Willamette Meridian; running thence South along the West line of the Northeast Quarter of the Northeast Quarter, South 0° 11' East, 1269.10 feet to an iron pin set in said line where the North line of Willow Street, if extended, would intersect said West line of said Northeast Quarter of the Northeast Quarter; thence East along said North line of Willow Street so extended 266.75 feet to an iron pin set in the West line of the right of way of the county road as now laid out running in a general Northerly and Southerly direction through said Section; thence running Northerly along the Westerly line of said County Road North 3° 14' East 263.32 feet to an iron pin; thence Northeasterly along said Westerly line of said road North 39° 32' East, 276.88 feet to an iron pin; thence running Northerly along said Westerly line of said County Road North 41° 22' East 139.15 feet to an iron pin; thence running Northerly along said Westerly line of said County Road North 16° 38! East 110.22 feet to an iron pin; thence running Northerly along said Westerly line of said County Road North 40 18 West 151.76 feet to an iron pin; thence running Northerlyalong said Westerly line of said County Road North 12° 28' West 272.80 feet to an iron pin; thence Northerly along the Westerly line of said County Road North1° 40° West 164.1 feet, more or less, to an iron pin set at the point of intersection of said Westerly line with the East and West Section line common to said Section 17 and to Section 8; thence Westerly along said Section line West 511. 4 feet, more or less, to place of beginning.

That a legal description of the land adjacent to the afore-said part of the County Roads are: The portion of the Northeast Quarter of the Northeast Quarter of Section 17 described in said Moltke Deed and the West Half of Section 8, all in Township 1 South, Range 32, E.W.M. and the names of the owners of said land are as follows: A. W. Moltke, Town of Pilot Rock, W. N. Royer, Ruth Hartman and Fred L. Hartman, her husband, Glen Newquist, Twigg Hinkle and Fred Hinkle, Grace Runyan and George Runyan, her husband and J. S. Reimer and Mary K. Reimer, his wife.

Three-Order of Vacation

be and the same hereby are vacated.

County Judge

Commissioner

Claude Meyers

Attest:

Four-Order of Vacation

In the Matter of Oregon Road,

wide on each side of the center line described as follows; beginning at a point which point is approximately N 50°15' East a distance of 587 feet from the southwest corner of the SE¹ of SE¹ of Section 8. Township 1 South Range 32, E.W.M.; thence along a tangent with a bearing of N 12° 30' West a distance of 101.9 feet; thence around a 40° curve left with a center angle of 120° 00¹ left for a distance of 300 feet; thence along a tangent with a bearing of S 47° 30' West for a distance of 255.1 feet to a point in the property line which point is 364 feet north of the point of beginning. To have and to hold the same, unto the County of Umatilla, State of Oregon, for the purpose of a public road forever. In Witness Whereof,8he has hereunto set her hand and her seal	known as the County Road Number 908A
of the County ofUmatilla_ in the State of Oregon, in consideration of the benefits and other valuable considerations, and the sum of	Know all men by these presents, That Mrs. J. M. Royer a widow
in the State of Oregon, in consideration of the benefits and other valuable considerations, and the sum of	
paid. 19. Der	of the County of Umatilla
paid. 10. Nex	
has granted, bargained, sold and conveyed, and by these presents does grant, bargain, sell and convey unto the County of Umatilla, State of Oregon, the following described parcel of land, situate in Umatilla County, State of Oregon, to-wit: A strip of land 50 feet wide, being 30 feet wide on each side of the center line described as follows; beginning at a point which point is approximately N 50°15' East a distance of 587 feet from the southwest corner of the SE' of SE' of Section 8, Township 1 Sout? Range 32, E.W.M.; thence along a tangent with a bearing of N 12° 50' West a distance of 101.9 feet; thence around a 40° curve left with a center single of 120° 00' left for a distance of 300 feet; thence along a tangent with a bearing of S 47° 30' West for a distance of 255.1 feet to a point in the property line which point is 364 feet north of the point of beginning. To have and to hold the same, unto the County of Umatilla, State of Oregon, for the purpose of a public road forever. In Witness Whereof, She has hereunto set her hand and her seal this 10" day of Dea 19.94. Signed, sealed and delivered in presence of Signed, sealed and sealed sea	
vey unto the County of Umatilla, State of Oregon, the following described parcel of land, situate in Umatilla County, State of Oregon, to-wit: A strip of land 60 feet wide, being 30 feet wide on each side of the center line described as follows; beginning at a point which point is approximately N 50°15' East a distance of 587 feet from the southwest corner of the SE' of SE' of Section 8, Township 1 South Range 32, E.W.M.; thence along a tangent with a bearing of N 12° 30' West a distance of 101.9 feet; thence around a 40° curve left with a center single of 120° 00' left for a distance of 300 feet; thence along a tangent with a bearing of S 47° 30' West for a distance of 255.1 feet to a point if the property line which point is 364 feet north of the point of beginning. To have and to hold the same, unto the County of Umatilla, State of Oregon, for the purpose of a public road forever. In Witness Whereof, She has hereunto set her hand and her seal this 10" day of Dec 19.94. Signed, sealed and delivered in presence of (Seal)	paid to her the receipt whereof is hereby acknowledged by her
Umatilla County, State of Oregon, to-wit: A strip of land 60 feet wide, being 30 feet wide on each side of the center line described as follows; beginning at a point which point is approximately N 50°15' East a distance of 587 feet from the southwest corner of the SE4 of SE4 of Section 8, Township 1 South Range 32, E.W.M.; thence along a tangent with a bearing of N 12° 30' West a distance of 101.9 feet; thence around a 40° curve left with a center emgle of 120° 00' left for a distance of 300 feet; thence along a tangent with a bearing of S 47° 30' West for a distance of 255.1 feet to a point in the property line which point is 364 feet north of the point of beginning. To have and to hold the same, unto the County of Umatilla, State of Oregon, for the purpose of a public road forever. In Witness Whereof, She has hereunto set her hand and her seal this 10" day of Dear 1924. Signed, sealed and delivered in presence of (Seal)	hasgranted, bargained, sold and conveyed, and by these presents does grant, bargain, sell and con-
wide on each side of the center line described as follows; beginning at a point which point is approximately N 50°15' East a distance of 587 feet from the southwest corner of the SEL of SEL of Section 8. Township 1 South Range 32, E.W.M.; thence along a tangent with a bearing of N 12° 30' West a distance of 101.9 feet; thence around a 40° curve left with a center amgle of 120° 00' left for a distance of 300 feet; thence along a tangent with a bearing of S 47° 30' West for a distance of 255.1 feet to a point in the property line which point is 364 feet north of the point of beginning. To have and to hold the same, unto the County of Umatilla, State of Oregon, for the purpose of a public road forever. In Witness Whereof, She has hereunto set her hand and her seal this 10" day of Dear 1927. Signed, sealed and delivered in presence of (Seal)	vey unto the County of Umatilla, State of Oregon, the following described parcel of land, situate in
point which point is approximately N 50°15' East a distance of 587 feet from the southwest corner of the SE' of SE' of Section 8, Township 1 South Range 32, E.W.M.; thence along a tangent with a bearing of N 12° 30' West a distance of 101.9 feet; thence around a 40° curve left with a center angle of 120° 00' left for a distance of 300 feet; thence along a tangent with a bearing of S 47° 30' West for a distance of 255.1 feet to a point if the property line which point is 364 feet north of the point of beginning. To have and to hold the same, unto the County of Umatilla, State of Oregon, for the purpose of a public road forever. In Witness Whereof, She. has. hereunto set. her hand and her seal. this. 10" day of Sea. 1924. Signed, sealed and delivered in presence of (Seal)	Umatilla County, State of Oregon, to-wit: A strip of land 60 feet wide, being 30 fee
From the southwest corner of the SE1 of SE1 of Section 8, Township 1 South Range 32, E.W.M.: thence along a tangent with a bearing of N 12° 50' West a distance of 101.9 feet; thence around a 40° curve left with a center angle of 120° 00' left for a distance of 300 feet; thence along a tangent with a bearing of S 47° 30' West for a distance of 255.1 feet to a point if the property line which point is 364 feet north of the point of beginning. To have and to hold the same, unto the County of Umatilla, State of Oregon, for the purpose of a public road forever. In Witness Whereof, She. has. hereunto set. her hand and her seal. this 12" day of See 1924. Signed, sealed and delivered in presence of (Seal)	wide on each side of the center line described as follows; beginning at a
Range 32, E.W.M.; thence along a tangent with a bearing of N 12° 30' West a distance of 101.9 feet; thence around a 40° curve left with a center angle of 120° 00' left for a distance of 300 feet; thence along a tangent with a bearing of S 47° 30' West for a distance of 255.1 feet to a point in the property line which point is 364 feet north of the point of beginning. To have and to hold the same, unto the County of Umatilla, State of Oregon, for the purpose of a public road forever. In Witness Whereof, She has hereunto set her hand and her seal this 10" day of Dear 1924. Signed, sealed and delivered in presence of (Seal)	point which point is approximately N 50°15' East a distance of 587 feet
a distance of 101.9 feet; thence around a 40° curve left with a center angle of 120° 00° left for a distance of 300 feet; thence along a tangent with a bearing of \$ 47° 30° West for a distance of 255.1 feet to a point if the property line which point is 364 feet north of the point of beginning. To have and to hold the same, unto the County of Umatilla, State of Oregon, for the purpose of a public road forever. In Witness Whereof, She has hereunto set her hand and her seal this 10" day of Dee 1924. Signed, sealed and delivered in presence of (Seal)	from the southwest corner of the SE1 of SE1 of Section 8, Township 1 South
magle of 120° 00' left for a distance of 300 feet; thence along a tangent with a bearing of S 47° 30' West for a distance of 255.1 feet to a point if the property line which point is 364 feet north of the point of beginning. To have and to hold the same, unto the County of Umatilla, State of Oregon, for the purpose of a public road forever. In Witness Whereof, She has hereunto set her hand and her seal this 10" day of Dee 1924. Signed, sealed and delivered in presence of (Seal)	Range 32, E.W.M.: thence along a tangent with a bearing of N 12° 30' West
with a bearing of S 47° 30' West for a distance of 255.1 feet to a point in the property line which point is 364 feet north of the point of beginning. To have and to hold the same, unto the County of Umatilla, State of Oregon, for the purpose of a public road forever. In Witness Whereof, She has hereunto set her hand and her seal this 10" day of 255.1 feet to a point in the point of beginning. Low function of S 47° 30' West for a distance of 255.1 feet to a point in the point of beginning.	a distance of 101.9 feet: thence around a 40° curve left with a center
To have and to hold the same, unto the County of Umatilla, State of Oregon, for the purpose of a public road forever. In Witness Whereof, She has hereunto set her hand and her seal this 10" day of State 1924. Signed, sealed and delivered in presence of (Seal)	angle of 120° 00' left for a distance of 300 feet; thence along a tangent
To have and to hold the same, unto the County of Umatilla, State of Oregon, for the purpose of a public road forever. In Witness Whereof, She has hereunto set her hand and her seal this 10" day of Dec 1924. Signed, sealed and delivered in presence of (Seal)	with a bearing of S 47° 30' West for a distance of 255.1 feet to a point
To have and to hold the same, unto the County of Umatilla, State of Oregon, for the purpose of a public road forever. In Witness Whereof, She has hereunto set her hand and her seal this 10" day of Dec 1924. Signed, sealed and delivered in presence of (Seal)	
In Witness Whereof, She has hereunto set her hand and her seal this 10" day of Des , 1924. Signed, sealed and delivered in presence of (Seal)	
In Witness Whereof, She has hereunto set her hand and her seal this 10" day of Dea , 1924. Signed, sealed and delivered in presence of (Seal)	
In Witness Whereof, She has hereunto set her hand and her seal this 10" day of Dea , 1924. Signed, sealed and delivered in presence of (Seal)	
In Witness Whereof, She has hereunto set her hand and her seal this 10" day of Dea , 1924. Signed, sealed and delivered in presence of (Seal)	
In Witness Whereof, She has hereunto set her hand and her seal this 10" day of Dea , 1924. Signed, sealed and delivered in presence of (Seal)	
In Witness Whereof, She has hereunto set her hand and her seal this 10" day of Dea , 1924. Signed, sealed and delivered in presence of (Seal)	
In Witness Whereof, She has hereunto set her hand and her seal this 10" day of Des , 1924. Signed, sealed and delivered in presence of (Seal)	
In Witness Whereof, She has hereunto set her hand and her seal this 10" day of Dea , 1924. Signed, sealed and delivered in presence of (Seal)	
In Witness Whereof, She has hereunto set her hand and her seal this 10" day of 2 2 1934. Signed, sealed and delivered in presence of (Seal)	To have and to hold the same, unto the County of Umatilla, State of Oregon, for the purpose of a public road forever.
Signed, sealed and delivered in presence of (Seal)	
Signed, sealed and delivered in presence of (Seal)	
Signed, sealed and delivered in presence of (Seal)	
Signed, sealed and delivered in presence of (Seal)	In Witness Whereof, She has hereunto set her hand and her seal
Signed, sealed and delivered in presence of (Seal)	this. 10" day of 2 22 , 1924.
1 OH-1	Un f URoyer (Seal)
Males (Seal)	Signed, sealed and delivered in presence of (Seal)
(Mino (A Mr.)	J. O. Halis (Seal)
(Seal)	Offm. Q. Meiners (Seal)

do hereby certify that on appeared before me	ecuted the within instru	ment, and acknowledge y act and deed, for the	A. D. 1934 ne known to be the ed that She purposes herein n	individual
		My Commission exp	heahure Condictor State of	Oregon.
ys, x x y	on Page 10 Records of Deeds of said county. Witness my hand and seal of office affixed. Recorder of Conveyances. By Said M. Mala Deputy	STATE OF OREGON, County of Umatilla, ss. I certify that the within instrument was received for record on the 14 day of Acetalog. A.D. 1924, at 9:46 o'clock and recorded in Book 146.	TO UMATILLA COUNTY State of Oregon	RIGHT OF WAY DEED

In the Matter of Oregon Road,

known as the County Road Number 908 A
Know all men by these presents, That Henry Schultz and Margaret Schultz
his wife
of the County of Umatilla
in the State of Oregon, in consideration of the benefits and other valuable considerations, and the sum
ofDollar
paid to them the receipt whereof is hereby acknowledged by them
have granted, bargained, sold and conveyed, and by these presents dogrant, bargain, sell and con-
vey unto the County of Umatilla, State of Oregon, the following described parcel of land, situate in
Umatilla County, State of Oregon, to-wit: A strip of land 60 feet wide, being 30 feet
wide on each side of the center line described as follows: beginning at a
point which point is 364 feet north of the southwest corner of the SE1 of
SE1 of Section 8; Township 1 South, Range 32, E.W.M.: thence along a tange
with a bearing of S 47° 30' West for a distance of 213.2 feet: thence around
a 24° curve right with a central angle of 76° 37' Right for a distance of
319.2 feet: thence along a tangent with a bearing of N 55° 53' West for a
distance of 399.9 feet: thence around a 36° curve left with a central ang
of 112° 25' left for a distance of 312.2 feet: thence along a tangent with
a bearing of S 11° 42' West for a distance of 141.4 feet: thence around a
20° 6' curve right with a central angle of 79° 43! Right for a distance of
398.6 feet to a point in the center of the present County Road, said point
being 1254 feet west of the point of beginning.
La de la desta de
To have and to hold the same, unto the County of Umatilla, State of Oregon, for the purpose of a ublic road forever.
In Witness Whereof, they have hereunto set their hand and their seal
Masony Schult (Seal)
Signed, sealed and delivered in presence of Margaret Schulk S((Seal))
Dim Bales (Seal)
(Seal)

STATE OF OREGON, County of Umatilla, ss.	C 7200
I, Clive S, Cheshire	a Notary Public in and for the State of Oregon,
do hereby certify that on this day of	A. D. 1934, personally
appeared before me Henry Schulb	and margaret Schools
7	to me known to be the individual.
described in and who executed the within instrum	nent, and acknowledged that they
	act and deed, for the purposes herein mentioned.
Given under my hand and official seal this	Chive be Charire
	Notary Public for State of Oregon.
	My Commission expires.
	cury Comunission expires.
OCH POPUL PRINCIPAL PRINCI	
# # # # B ! 2 D 2 ::	A: # I & K \
on Page // Re Deeds of said county. Witness my hand and office affixed. Anna M. Vathona Recorder of Convey By Sono M. Shafu. No Fees. XXX No.) D. P. Confusion Co.
n., age the soft the affi	TO THE S IN THE STATE OF THE ST
sain sain sain sain sain sain sain sain	TIII TIII OF Off of of olday
recorded coder	CL CL CALL ORI
orde ount hand of (e wi
Conv.	CO C
on Page 11 Recorded in Book 19.6 on Page 11 Records of Deeds of said county. Witness my hand and seal of office affixed. Omna M. Vathrag Recorder of Convéyances. By Sono M. Shafta Deputy Fees XXX No. 4113.	HEMY DEED Hemry Schultz Y Maxgaret Schultz To UMATILLA COUNTY State of Oregon STATE OF OREGON, County of Umatilla, ss. I certify that the within instrument was received for record on the 14th day of Necessary. A.D. 1934, at 9:48 o'clock
Records of	

Rah

19

IN THE COUNTY COURT OF THE STATE OF OREGON FOR UMATILLA COUNTY

In the matter of the re-alinement of : County Road through $E_{\bullet}\frac{1}{4}$ of the S.E. $\frac{1}{4}$: of Section 8 Twp. 1 S R 32 E. W. M.

order

Now on this day the re-alinement of County Road through S. E. \$\frac{1}{4}\$ of the S. E. \$\frac{1}{4}\$ of Section 8, Twp. 1 S. R. 32 E. W. M. has came up for hearing. Right of way deeds have been secured from Henry Schultz and Margaret Schultz and Mrs. J. M. Royer.

IT IS THEREFORE ORDERED that the same be declared a County Road and be given the number of 908A.

Dated this 12th day of December, 1934.

County Judge

County Commissioner

County Commissioner



State of Oregon

County of Umatilla

This instrument was received and recorded on

09-08-09 at 3:35

in the record of instrument code type DE-B&S

Instrument Number 2009-5560216 Fee 0.00

Office of County Records

Jean Jemphill
Records Officer

AFTER RECORDING RETURN TO:

Board of Commissioners' Journal 216 SE 4th Street Pendleton OR 97801

MAIL TAX STATEMENTS TO: Same as Present

RECEIVED

SEP 08 2009

UMATILLA COUNTY RECORDS

STATUTORY BARGAIN AND SALE DEED RIGHT OF WAY

JAMES D. HATLEY, EVELYN E. HATLEY and JERRY A. HATLEY, Grantors, convey to UMATILLA COUNTY, OREGON, Grantee, the following described real property:

A road right of way described in Exhibit A attached hereto and by this reference incorporated herein.

The consideration for this conveyance is -0- dollars, plus other good and valuable consideration, the receipt of which is hereby acknowledged.

BEFORE SIGNING OR ACCEPTING THIS INSTRUMENT, THE PERSON TRANSFERRING FEE TITLE SHOULD INQUIRE ABOUT THE PERSON'S RIGHTS, IF ANY, UNDER ORS 195.300, 195.301 AND 195.305 TO 195.336 AND SECTIONS 5 TO 11, CHAPTER 424, OREGON LAWS 2007. THIS INSTRUMENT DOES NOT ALLOW USE OF THE PROPERTY DESCRIBED IN THIS INSTRUMENT IN VIOLATION OF APPLICABLE LAND USE LAWS AND REGULATIONS. BEFORE SIGNING OR ACCEPTING THIS INSTRUMENT, THE PERSON ACQUIRING FEE TITLE TO THE PROPERTY SHOULD CHECK WITH THE APPROPRIATE CITY OR COUNTY PLANNING DEPARTMENT TO VERIFY THAT THE UNIT OF LAND BEING TRANSFERRED IS A LAWFULLY ESTABLISHED LOT OR PARCEL, AS DEFINED IN ORS 92.010 OR 215.010, TO VERIFY THE APPROVED USES OF THE LOT OR PARCEL, TO DETERMINE ANY LIMITS ON LAWSUITS AGAINST FARMING OR FOREST PRACTICES AS DEFINED IN ORS 30.930 AND TO INQUIRE ABOUT THE RIGHTS OF NEIGHBORING PROPERTY OWNERS, IF ANY, UNDER ORS 195.300, 195.301 AND 195.305 TO 195.336 AND SECTIONS 5 TO 11, CHAPTER 424, OREGON LAWS 2007.

DATED this 15th day of V

James D. Hatley

Évelyn E Hatley

Terry A. Matley

STATE OF OREGON)) ss	
County of Umatilla) 33	July (), 2009.
Personally appeare acknowledged the foregoin	d the above named JAM ng instrument to be the	IES D. HATLEY and EVELYN E. HATLEY and ir voluntary act.
Before me:		Notary Public for Oregon 2-7-7
OFFICIAL SI GWEN FJE NOTARY PUBLIC- COMMISSION NO MY COMMISSION EXPIRE	ELD -OREGON 0. 431159	My commission expires: 8 2 1 / 2
STATE OF OREGON)) ss	0 1 15
County of Umatilla) 33	, 2009.
Personally appeared instrument to be his volunt		RY A. HATLEY and acknowledged the foregoing
Before me:		Guertfeld
OFFICIAL S	EAL	Notary Public for Oregon My commission expires: 27-12

OFFICIAL SEAL GWEN FJELD NOTARY PUBLIC-OREGON COMMISSION NO. 431159



ACCEPTED BY UMATILLA COUNTY by its Board of Commissioners


W. Lawrence Givens, Commissioner

Dennis D. Doherty, Commissioner

William S. Hansell, Commissioner

State of Oregon)
) ss
County of Umatilla)
September 8, 2009.

Personally appeared before me the within named W. Lawrence Givens, Dennis D. Deherty and William S. Hansell, and acknowledged the foregoing to be the voluntary act and deed of Umatilla County, Oregon.



ATTEST:

Office of County Records

Records Officer



3 - Statutory Bargain and Sale Deed



Notary Public for Oregon



EXHIBIT "A"

Legal description for a road right of way.

All of that land located in the Southwest Quarter of the Southeast Quarter of Section 8, Township 1 South, Range 32 East, Willamette Meridian, Umatilla County, Oregon, being more particularly described as follows:

Beginning at a point on the East line of the Southwest Quarter of the Southeast Quarter of said Section 8 which lies North 0°22'03" East a distance of 430.71 feet from the Southeast Corner of said Southwest Quarter of the Southeast Quarter; thence South 46°23'07" West a distance of 107.59 feet; thence 334.74 feet along the arc of a curve to the right having a radius of 250.54 feet and a central angle of 76°33'05", the long chord of which bears South 84°39'39" West a distance of 310.40 feet; thence 342.92 feet along the arc of a curve to the left having a radius of 306.70 feet and a central angle of 64°03'45", the long chord of which bears North 89°05'40" West a distance of 325.33 feet, to a point which lies on the Hatley / Cook common boundary as said boundary is described in the deed recorded October 9, 2008 as Instrument Number 2008-5430217 in Microfilm Reel 543, Page 217 of the deed Records of Umatilla County, Oregon; thence along said common boundary by the following courses and distances: South 58°51'43" West a distance of 272.87 feet; thence South 56°10'39" West a distance of 199.13 feet; thence South 49°16'56" West a distance of 50.95 feet; thence South 0°34'49" West a distance of 35.94 feet to a point on the South line of said Section 8; thence along said south line of Section 8, South 89°25'11" East a distance of 41.71 feet; thence 17.48 feet along the arc of a curve to the left having a radius of 230.00 feet and a central angle of 4°21'20", the long chord of which bears North 58°21'19" East a distance of 17.48 feet; thence North 56°10'39" East a distance of 216.73 feet; thence North 58°51'43" East a distance of 271.40 feet; thence 275.89 feet along the arc of a curve to the right having a radius of 246.70 feet and a central angle of 64°04'30", the long chord of which bears South 89°06'02" East a distance of 261.74 feet; thence 414.91 feet along the arc of a curve to the left having a radius of 310.54 feet and a central angle of 76°33'05", the long chord of which bears North 84°39'39" East a distance of 384.73 feet; thence North 46°23'07" East a distance of 49.69 feet to a point on the East line of the Southwest Quarter of the Southeast Quarter of said Section 8; thence along said line to the point of beginning, North 0°22'03" East a distance of 83.38 feet.

EXCEPTING THEREFROM: Any portion of the above described premises that lie within the boundaries of that certain Right of Way conveyed to Umatilla County by the deed recorded December 14, 1934 at Page 11 of Book 146, deed records of said Umatilla County, Oregon.

REGISTERED
PROFESSIONAL
LAND SURVEYOR

COREGON
JULY 9, 2001
STEPHEN K. HADDOCK
56295LS

RENEWAL DATE 6-30-09





BEFORE THE BOARD OF COMMISSIONERS FOR UMATILLA COUNTY

STATE OF OREGON

IN THE MATTER OF THE VACATION OF)	
A PORTION OF COUNTY ROAD NO. 908A,)	ORDER NO. RD2009-40
A DEEDED RIGHT OF WAY NEAR THE CITY)	
OF PILOT ROCK, OREGON)	

WHEREAS, pursuant to ORS 368.341, the Umatilla County Board of Commissioners received and accepted a petition, signed by 100 percent of the abutting property owners, to initiate proceedings to vacate an unused portion of County Road No. 908A, a part of which is also known as County Road No. 1388, Stock Drive Road, located in Section 8, Township 1 South, Range 32 E.W.M., near the west city limits of Pilot Rock, Oregon, and

WHEREAS, pursuant to ORS 368.346, the Board of Commissioners directed the Public Works Department to prepare and file a written report including a recommendation as to whether the vacation would be in the public interest, and

WHEREAS, the Department of Public Works, after reviewing the proposed action, has recommended that the road be vacated, and

WHEREAS, ORS 368.351 allows a county governing body to vacate public property without holding a public hearing if the petition to vacate contains signatures of 100 percent of owners of property abutting a proposed vacation, and

WHEREAS, ORS 368.366(2) allows a county governing body to determine the vesting of the property vacated:

NOW THEREFORE IT IS HEREBY ORDERED that the following described portions of County Road No. 908A be vacated and that ownership of the vacated property shall vest as described:

Parcel 1 A Portion of County Road No. 908A Umatilla County to Ivan and Colleen Cook – Tax Lot 1200

Commencing at a brass-capped monument marking the South ¼ Corner of Section 8, Township 1 South, Range 32 E. W. M.; thence N39°18'59"E, 34.06 feet to a point on the northerly right of way line of County Road No. 908A and the true point of beginning of this description; thence 287.50 feet along a 256.49-foot radius curve left (the long chord bears N45°51'00"E, 272.69 feet); thence N13°44'18"E, 141.40 feet; thence 371.06 feet along a 189.12-foot radius curve right (the long chord bears N69°56'48"E, 314.34 feet); thence S53°50'42"E, 163.89 feet to a point marking the intersection of the northerly right of way line of County Road No. 908A and the common line between that property owned by Ivan and Colleen Cook and James, Evelyn, and Jerry Hatley; thence S62°15'43"W, 11.50 feet along said

Original to: Umatilla County Commissioner's Journal Copy to: Umatilla County Counsel Doug Olsen



Order No. RD2009-40 Page 2

common boundary line to a 5/8" iron rebar with orange plastic cap; thence S60°36'04"W, 54.57 feet along said common boundary line to its intersection with the southerly right of way line of County Road No. 908A; thence N53°50'42"W, 136.25 feet; thence 253.34 feet along a 129.12-foot radius curve left (the long chord bears S69°56'48"W, 214.61 feet); thence S13°44'18"W, 141.40 feet; thence 139.64 feet along a 316.49-foot radius curve right (the long chord bears S26°22'40"W, 138.51 feet to the intersection of the southerly right of way line of County Road No. 908A and the common line between the Hatley and Cook parcels; thence S56°10'38"W, 18.67 feet along said common boundary line to a 5/8" iron rebar with orange plastic cap; thence S56°10'38"W, 19.01 feet; thence 95.76 feet along a 170.00-foot radius curve left (the long chord bears S72°18'53"W, 94.50 feet); thence S88°27'08"W, 71.09 feet to the point of beginning.

The above described parcel is a portion of County Road No. 908A, deeded to Umatilla County by Mrs. J. M. Royer and Henry and Margaret Schultz in 1934, Book 146, Pages 10 and 11, deed records, and contains 1.14 acres, more or less. Bearings are based on Survey No. 08-139-B filed in the Umatilla County Surveyor's Office.

Parcel #2 A Portion of County Road No. 908A Umatilla County to James, Evelyn, and Jerry Hatley – Tax Lot 300

Commencing at a brass-capped monument marking the South ¼ Corner of Section 8, Township 1 South, Range 32 E.W.M.; thence N61°50′43″E, 704.38 feet to a point on the southerly right of way line of County Road No. 908A and the true point of beginning; thence N53°50′42″W, 0.40 foot along said southerly right of way line; thence departing from said southerly right of way line on a bearing of N60°53′25″E and a distance of 66.06 feet to a point on the northerly right of way line of said County Road No. 908A; thence S53°50′43″E, 14.09 feet along said northerly right of way line; thence departing from said northerly right of way line along a 306.70-foot radius curve left a distance of 73.03 feet (the long chord bears S70°42′57″W, 72.86 feet) to the point of beginning.

The above described parcel is a portion of County Road No. 908A, deeded to Umatilla County by Mrs. J. M. Royer and Henry and Margaret Schultz in 1934, Book 146, Pages 10 and 11, deed records, and contains 0.01 acre, more or less. Bearings are based on Survey No. 08-139-B filed in the Umatilla County Surveyor's Office.

Parcel #3 A Portion of County Road No. 908A Umatilla County to James, Evelyn, and Jerry Hatley – Tax Lot 302

Commencing at a brass-capped monument marking the South ¼ Corner of Section 8, Township 1 South, Range 32 E. W. M.; thence N66°46′09″E, 737.56 feet to a point on the southerly right of way line of County Road No. 908A and the true point of beginning; thence 85.75 feet along a 246.70-foot radius curve right (the long chord bears N81°28′07″E, 85.32 feet) to a point on the northerly right of way line of County Road No. 908A; thence S53°50′43″E, 132.34 feet along said northerly right of way line; thence 248.70 feet on a 208.73-foot radius curve left (the long chord bears S87°58′44″E, 234.25 feet) along said northerly right of way line;



Order No. RD2009-40 Page 3

thence departing from said northerly right of way line along a 310.54-foot radius curve left a distance of 44.43 feet to the common boundary line between the parcels owned by James, Evelyn, and Jerry Hatley and Douglas and Tammy Austin; thence S0°22'03"W, 52.87 feet along said common boundary line to a point on the southerly right of way line of County Road No. 908A; thence continuing on said southerly right of way line along a 268.73-foot radius curve right a distance of 333.56 feet (the long chord bears N89°24'15"W, 312.56 feet); thence N53°50'43"W, 193.00 feet to the point of beginning.

The above described parcel is a portion of County Road No. 908A, deeded to Umatilla County by Mrs. J. M. Royer and Henry and Margaret Schultz in 1934, Book 146, Pages 10 and 11, deed records, and contains 0.66 acre, more or less. Bearings are based on Survey No. 08-139-B filed in the Umatilla County Surveyor's Office.

Parcel 4 A Portion of County Road No. 908A Umatilla County to Douglas and Tammy Austin – Tax Lot 303

Commencing at a brass-capped monument marking the South ¼ Corner of Section 8, Township 1 South, Range 32 E. W. M.; thence N81°22'38"E, 1159.24 feet to a point at the intersection of the southerly line of County Road No. 908A and the common boundary line between the parcels owned by James, Evelyn, and Jerry Hatley and Douglas and Tammy Austin and the true point of beginning; thence departing from the southerly road right of way line on a bearing of N0°22'03"E and a distance of 52.87 feet along the common Hatley and Austin boundary line; thence 147.69 feet along a 310.54-foot radius curve left (the long chord bears N60°00'37"E, 146.31 feet); thence N46°23'07"E, 49.69 feet to a 5/8" iron rebar on the north-south centerline of the Southeast ¼ of Section 8; thence S0°22'03"W, 22.97 feet along said north-south centerline of the Southeast ¼ of Section 8 to a point on the southerly right of way line of County Road No. 908A; thence S49°32'18"W, 187.28 feet along said southerly right of way line; thence continuing on said southerly right of way line along a 268.73-foot radius curve right a distance of 25.79 feet (the long chord bears S52°17'15"W, 25.78 feet) to the point of beginning.

The above described parcel is a portion of County Road No. 908A, deeded to Umatilla County by Mrs. J. M. Royer and Henry and Margaret Schultz in 1934, Book 146, Pages 10 and 11, deed records, and contains 0.10 acre, more or less. Bearings are based on Survey No. 08-139-B filed in the Umatilla County Surveyor's Office.

Dated this 8th day of September, 2009.

Order No. RD2009-40 Page 4

UMATILLA COUNTY

BOARD OF COMMISSIONERS

W, Lawrence Givens, Chairman

Dennis D. Doherty, Commissioner

William S. Hansell, Commissioner



ATTEST: OFFICE OF COUNTY RECORD

By: Records Officer

APPROVED AS TO FORM:

Doug Olsen, County Counsel

State of Oregon

County of Umatilla

This instrument was received and recorded on

09-08-09 at 3:35

in the record of instrument code type DE-ORDER

2009-5560215 Instrument Number 0.00

Office of County Records

Records Officer

STOCK DRIVE ROAD RE-ALIGNMENT AND RIGHT OF WAY VACATION DETAIL LOCATED IN THE SE 1/4 OF SECTION 8, TOWNSHIP I SOUTH, RANGE 32 E. W. M. FEBRUARY, 2009

LANDS OF COOK

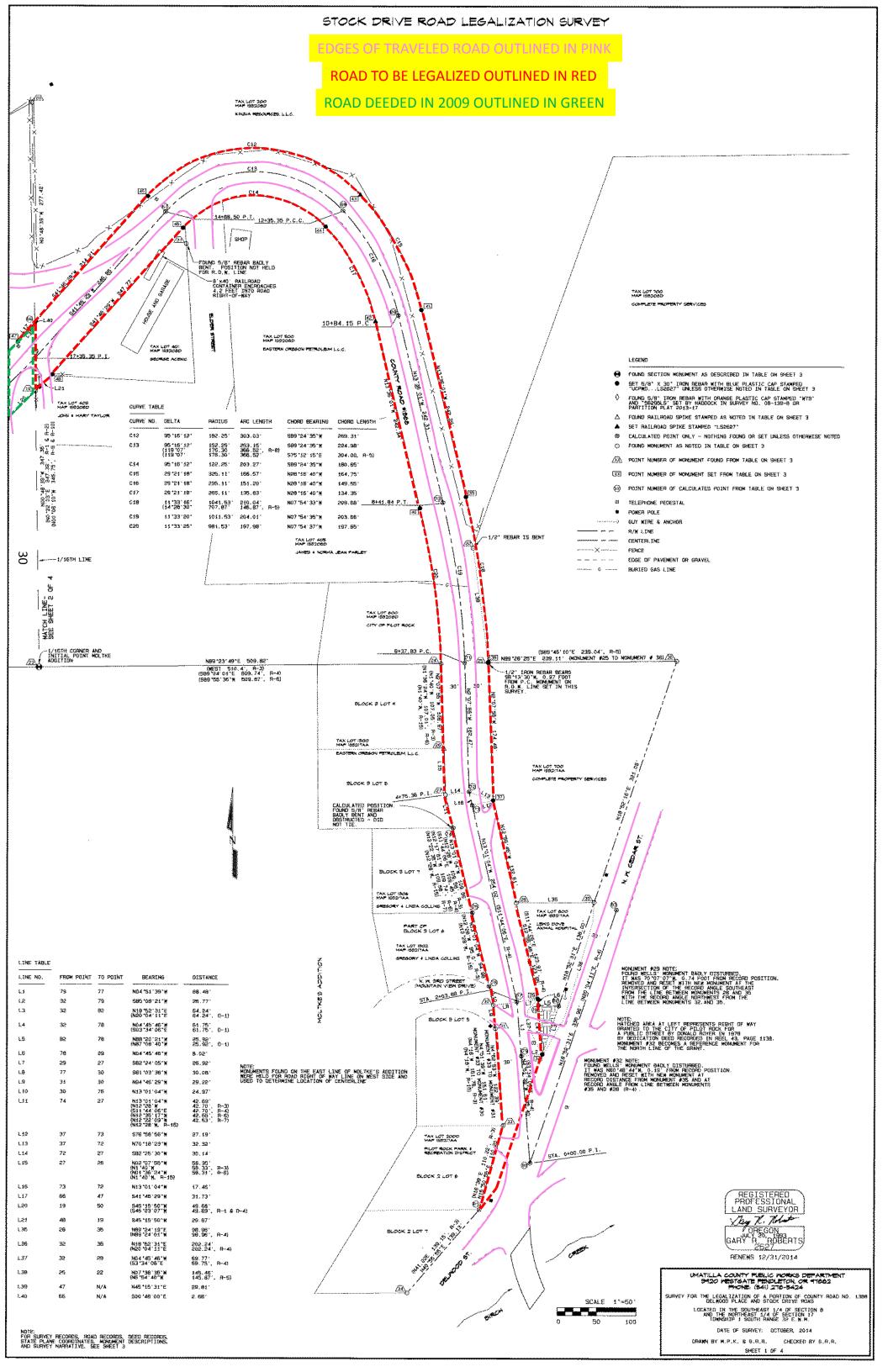
PARCEL #2
A PORTION OF ROAD NO. 90BA
UMATILLA COUNTY TO
JAMES, EVELYN, & JERRY HATLEY
O.01 AC. **/-

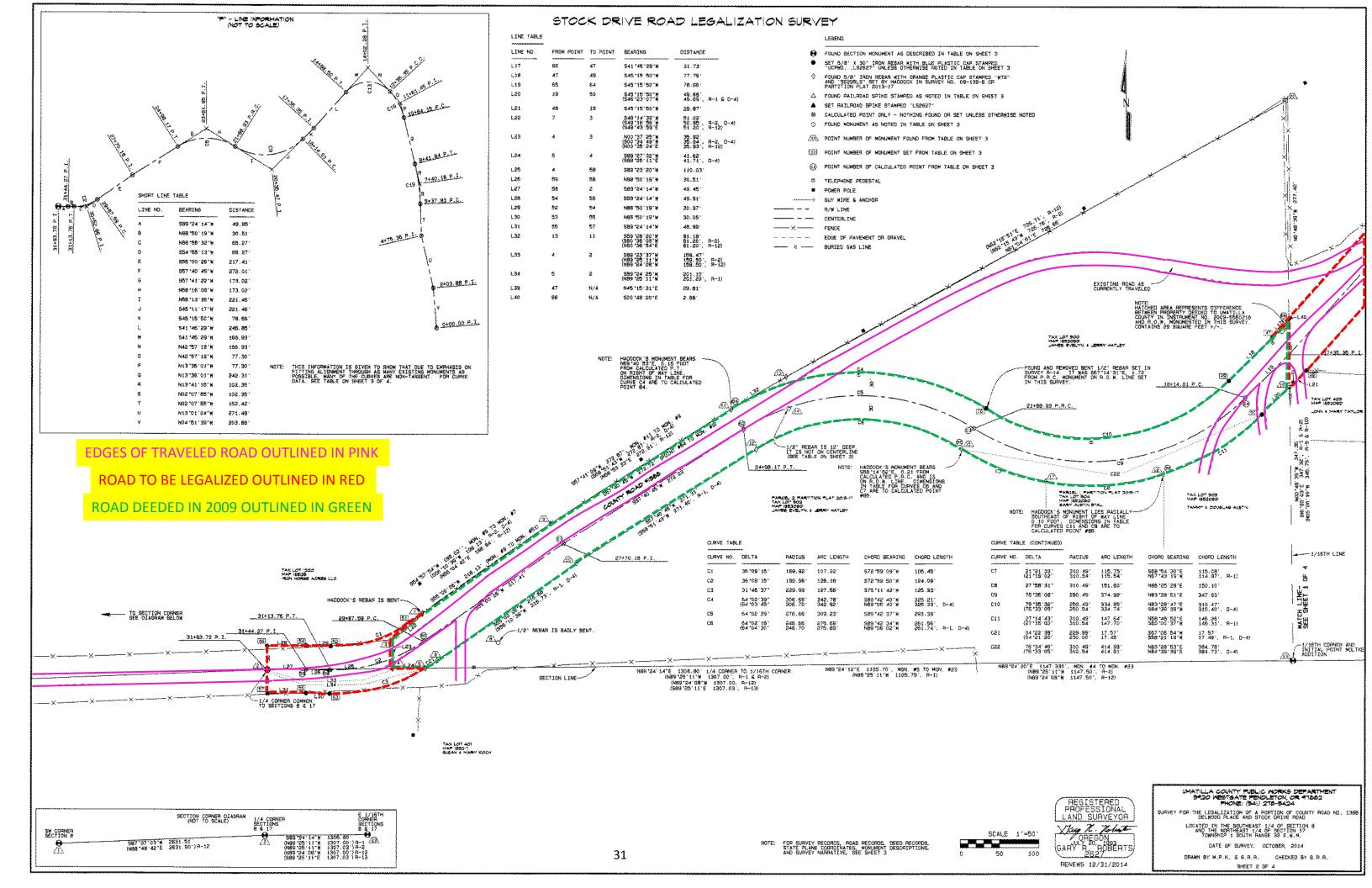
SCALE 1"=100' LANDS OF HATLEY 200 100 -JAMES, EVELYN, AND JERRY HATLEY TO UMATILLA COUNTY 0.69 AC. +/- NET LANDS OF COOK OVERLAP, NEW & OLD R/W 0.20 AC. A PORTION OF ROAD NO. 908A
UMATILLA COUNTY TO
IVAN & COLLEEN COOK
1.14 AC. +/-LANDS OF COOK THE CONNECTION FROM THE
WEST END OF THE HATLEY
PROPERTY TO THE 1/4 CORNER
WILL BE CLARIFIED BY A ROAD
LEGALIZATION PROCEEDING -JAMES, EVELYN, & JERRY HATLEY TO UMATILLA COUNTY 0.77 AC. +/- NET PARCEL #4
A PORTION OF ROAD
NO. 908A
UMATILLA COUNTY OVERLAP, NEW & OLD R/W 0.01 AC. TO DOUGLAS & TAMMY AUSTIN 0.10 AC. +/-A PORTION OF ROAD NO. 908A SECTION 8 LANDS OF HATLEY UMATILLA COUNTY TO

JAMES, EVELYN, AND JERRY HATLEY

0.66 AC. +/-LANDS OF AUSTIN

LANDS OF KOCH





STOCK DRIVE ROAD LEGALIZATION SURVEY

MONUMENTS SET

MONUMENT	STATION	OFFSET FROM CL	DREGON NORTH ZONE NAO DS (191) STAYE REAME COORDINATES INTERNATIONAL FEET NORTHING EASTING	DESCRIPTION
	21+86.93 P.R.C.	30.901 RT.	666, 120.83 8, 527, 958.91	B/8" K 30" IRON REBAR WITH BUR PLASTED CAP MARKED "UCPHOL82627"
28	2403.88 P.B.T.	26,921 RT.	667, 384, 12 8, 626, 969, 52	5/8" X 30" IRON REBAR WITH BLUE PLASTIC CAP MARKED "UCPWO A.S2627"
35	1+35,40 P.O.T.	26.77° A7.	667, 3\$4,59 6, 626, 989, 32	5/8" X 30" INON REBAR WITH BLUE PLASTIC CAP MARKED "UCPMO & \$2687"
37	4+57.90 P.O.T.	27,19" RT.	667, 634, 17 8, \$26, 925, 12	8/8" X 90" IRON REBAR WITH BLUE PLASTIC CAP MARKED "UCPMOLS2627"
38	6+37.83 P.C.	30.00° 9T.	687, 608, 55 8, 626, 919, 53	5/8" X 30" IRON RESAR WITH BLUE PLASTIC CAP MARKED "UCPHOLS2627"
39	8+45.66 P.T.	30.001 AT.	668, 016, 22 5, 526, 390, 78	5/8" % 30" ERON REBAR WITH RESE PLASTIC CAP MARKED "SCPMDLS2827"
40	6+41.84 P.T.	30.00° LT.	558, 002, 07 8, 528, 232, 47	B/B" x 30° IRON REBAR MITH BLUE PLASTIC CAP MARKED "UCPMOLS2627"
41	10+84.15 P.C.	30.00 RT.	868, 251, 72 B, 628, 833.60	5/8" K 24" IRDN REBAR HIRM BLUE PLASTIC CAP MARKED "UCPMOLS2527"
42	\$0+84.15 P.C.	30,00° LT.	556, 237, 51 6, 526, 775, 48	RAILROAD SPIKE WITH PUNCH MARK STAMPED "L82827"
43	12+35,35 P.C.C.	30.00° 8%	688, 996, 81 8, 628, 755, 75	HAILROAD SPIKE WITH PUNCH MARK STAMPED "US2887"
44	12+35.35 0.0.0.	30.00° UT.	566, 366, 92 8, 628, 741, 84	8/8" X 22" IRON REBAR WITH BLUE PLASTIC CAP MARKED "UCPWDL52627"
45	14+89,50 P.T.	30.00° AT.	668, 394 . 03 8, 628, 486 . 46	BYB' X 30' IRON RESAR WITH BLUE PLASTIC CAP MARKED "UCPMD USBSST"
46	14988.50 P.T.	30.001 LT.	663, 354, 06 8, 628, 631, 20	5/8" X 36" TROM NEBAR WITH BLUE PLASTIC CAP MARKED "UCPMBL92627"
47	17434.44 P.O.T.	90.00′ AT.	558, 210, 62 8, 628, 328, 53	S/B' X 22 TRON REBAR WITH SLUE PLASTIC CAP WARKED "UCPMOL\$2627"
48	\$7+35,35 P.I.	30.01° LT	588, \$69, 28 8, 628, 366, 14	5/8" X 30" IRON REBAR WITH BLUE PLASTIC CAP MARKED "UCPHO L\$2627"
49	18+14.02 P.C.	30.00 RT.	568, 155, 88 B, 628, 267, 37	5/8" x 30" 19CN NEBAR WITH BLUE PLASTIC CAP MARKED TUCPWDLS2827"
50	18+14.03 P.C.	30.00° LT.	658, 113, 29 6, 628, 309, 63	5/8" X R4" IRON REBAR WITH BLUE PLASTIC CAP MARKED "USPWO 152627"
51	29+87.59 P.C.	30.00° AY.	687, 848.09 B, 627, 224, 54	5/8" x 30" IRON REBAR WITH BLUE PLASTIC CAP MARKED "UCPMD
52	31+13.71 P.T.	30.00° AT.	567, 817, 23 S. 697, 123,70	5/8" X 30" IRON REBAR WITH BLUE PLASFIC CAP MARKED "UDPMOLS2627"
53	35+13.76 P.T.	30.00 €1,	957, 757, 24 S, 627, 122, 49	578' X 30' ERON REBAR WITH BLUE PLASTIC CAP WARKED 'UCPNOLS8587'
5.4	36944.27 P.O.T.	30,0¢° AT.	\$67,617,86 8,5 2 7,092.74	B/R" X 30" IRON REBAR WITH BLUE PLASTIC CAP MARKED "UCPMOLS2627"
55	31+43-81 P.B.T.	30.00° LT.	557, 757, BS 8, 627, Q92, 45	5/8" X 30" JRON RESAR WITH BLUE PLASTIC CAP MARKED "UCPMOL\$2627"
56	31+93.72 P.O.T.	36.00' RT.	667, 917, 34 B, 627, 042, 84	5/8" X 30" IRON REBAR WITH BLUE PLASTED CAP MARKED "UCPWO \$88527"
87	91+93.72 P.Q.T.	30.001 LT.	657, 757, 34 8, 827, 043, 46	5/81 X 301 IRON REBAR WITH SLUE PLASTIC CAP MARKED "UCPWDCS2627"

MONJUNENTS FOUND

MONSUMENT	STATEON	OFFSET FROM CL	OREGON NORTH NAC '83 ('91) STATE PLANE O INTERNATIONAL NORTHING	COORDINATES	DESCRIPTION AND RECORD INFORMATION
1	N/A	N/A	567, 677.95	6. 624. 419. 91	FOUND 2-5/2 TNOW BRASS CAP SET BY PLS 2872, SURVEY R-12.
2	31+93.72 P.I.	0.001	667, 767, 94	8, 627, 043, 15	FOUND 2-5/2 INCH BRASS CAP SET BY PLS SERSES, SUPVEY R-\$3.
ä	30+23.03 P.O.C	21,09° FT.	667, 824, 95	9, 627, 202, 22	FOUND 5/8' ARBAM WITH ORANGE PLASTIC CAP MARKED 'NTS 36285LS', SUPPREY 9-2.
4	30*36.98 P.O.C.	52.17° ET.	657, 789, 03	a, \$27, 202, 61	FOUND 5/81 REBAR WITH DRANGE PLASTIC CAR MARKED "WES 56895LS", SURVEY R-2.
5	30+02.89 P.O.C.	30,00° ET.	867, 769 42	8, 627, 244, 23	FOUND 5/8" REBAR MITH ORANGE PLASTIC CAP WARKED "WIS SE295LS", SURVEY R-1.
6	29+87,59 P.C.	30.00° LT.	667, 798, 96	8, 627, 258, 99	MOUND 5/8" REBAR NITH CHANGE PLASTIC CAP MARKED "NITS 36295LS", SURVEY R-1.
7	29+66.60 ₽.0.T.	29.85' RT.	667, 953, 93	8, 627, 240, 28	FOUND BYB" REBAR MITH CHANGE PLASTIC CAP WARKED TWIS SERVELS". SUPVEY R-2.
á	29+10.51 P.O.T.	55.72" LT.	657, 822, 07	6, 627, 335, 66	FOUND 1/2" REBAR BADLY BENT, FIED SPIN POINT, SET BY PLS 346, SURVEY R-14.
9	27+70.38 P.I.	30.01" AY.	667, 979.1 8	8, 627, 403, 24	FOUND 8/8" RESAR WITH BRANGE PLASTIC CAP MARKED "WITS SERSELS", SURVEY N-2.
10	27+70.88 ₽.O.T	30.00° L7.	667, 923, 22	\$, 627, 436.50	FOUND 5/8' REBAR WITH DRANGE PLASTIC CAP MARKED 'MTS 86295LS', SURVEY 8-1.
12	24+98.03 P.O.C.	29.97° PT.	658, 119.04	8, 827, 833, 85	FOUND 5/8" REBAR WITH DRANGE PLASTIC CAR MARKED "WYS SERSELS", SURVEY 9-2.
12	24498.17 P.T.	30.001 LT.	866, 096, 28	8, 527, 665, 78	FOUND 5/8" NEBAR WITH OFFANDE PLASYIC CAP MARKED "MYS BS205KS", SUMVEY R-1.
£έ	24+25.90 P.O.C.	36.12° RT.	668, \$60.29	8, 827, 703, 77	FOUND 5/8" REBAR MISH CHANGE PLASTIC CAP MARKED "NTS 25298LS", SURVEY P+1.
14	24+34.60 P.O.C.	0.95" LT.	869, 120, 28	8, 627, 707, 19	FOUND 1/2° MEBAR & FOOT DEEP, SET BY PLS 346, SURVEY R-14.
15	21+8B.74 P.D.C.	30.00° LT.	668,069.80	6, 527, 927, 51	FOUND 5/B" REBAR WITH GRANGE PLASTIC CAP MARKED "MTS SEZUELS", SURVEY RAS.
17	20+84,36 P.Q.C.	30.00° L%.	868, 528.20	6, 626, 034, 70	FOUND 5/6" REBAR WITH ORANGE PLASTIC CAP MARKED "WIS SERVES", SURVEY R-5.
16	19+47.41 P.O.C.	30.30° L7.	686, 037, 47	8, 528, 184, 54	FOUND 5/8" RESAR WITH CHANGE PLASTIC CAP MARKED "WIS 56295LS", SURVEY A-3.
19	17+64.31 P.O.S.	30.00° UT.	55B. 14B.26	8, 828, 344, 92	FOUND 5/8" REBAR (CAP MISSING), SET BY PLS 933. SURVEY N-9
20	fe/A	N/Å	666, 511 . 67	6, 529, 339, 82	FOUND 5/8" REBAR WITH CHANGE PLASTIC CAP MARKED "WIS SERBELS", SURVEY R-1.
21	15+00.73 P.C.₹.	45,131 LT.	566, 334, 19	8, 528, 535,08	FOUND BYET MEBAR BADLY BENT, 1360 SPIN POINT, SET BY PLS 933, SURVEY A-8.
\$5	7+78,53 P.O.C.	25.66 BT	667, 955.74	8, 629, 900, 14	FOUND 1/2" REBAR BENT, FIED SPIN POINT. SET BY PLS 346, SURVEY R-5.
23	N/A	N/A	667, 800, 93	6, 628, 349.88	FOUND 2-1/2" BRABS DISK IN CONCRETE. INITIAL POINT OF MOLTKE ADDITION, SET BY PLS 110F, SUBVEY R-11.
24	\$€37.83 P.C.	30.00' LT.	567 , 8 06.30	6, 628, 859 . 67	FOUND 1/2" REBAR, SEY BY PE 197, SLAVEY R-3.
25	6+36.86 P.G.T.	29.93' Rt.	667, 807, 57	8, 525, 919, 49	FOUND 3/2' REBAR, SET BY PLS 346, SURVEY A-5.
26	5+30,85 P.G.T.	30.00° GT.	867, 699 . 40	8, 828, 863,65	FOUND FAIR DADURY RYCH HIM HOLD HAMM HOLD HIM BY BENEVER CHUICA CHUICA
27	4+75,36 P.I.	30.14" 17.	667, 641, 09	8, 628, 865, 62	FOUND 1/2" REBAR, SET BY PE 197. SURVEY A-3.
28	3+25.29 ₹.0.T.	26.99 AT.	567, 504, 92	8, 628, 955, 79	FOUND 5/8" REBAR, SET BY PLS 3108. SURVEY R-4.
30	2+01.74 P.O.T.	30.00° LT.	567, 375. 68	8, 688, 927, 53	FOUND \$721 REBAR, SET BY PE \$97, SURVEY 8-9.
91	5+72.53 P.D.T.	30.04° LT	887, 945, 77	8, 628, 929, 57	FOUND 1/2" REBAR, SET BY HE 197, SURVEY 4-3.
33	0450,13 P.B.Y.	30.00° LT.	667, 224.92	6, 528, 939, 98	FOUND 1/2" NEBAR, SET BY PE 197, SURVEY R-3.
34	N/A	N/A	867, D\$3.70	8, 626, 618, 73	FOUND 1/2" REBAR, SET BY PE 197, SURVEY R-3.
35	N/A	N/A	667, 505, 95	5, 529, 054 . 74	FQUND 5/8" NEBAR. SET BY PLS 1106, SURVEY R~4.
36	ħ/A	N/A	667, 809,77	8, 629, 156, 59	FOUND 1/2° REBAR, SET BY PLS 346, SURVEY R-5.

SUBVEY WARRATIVE

THIS SURVEY NAS PERFORMED TO MONUMENT A PORTION OF COUNTY FUND 1308 FOR LEGALIZATION PURDOSES AT THE REDUEST OF THE LMATILLA COUNTY SDARD OF COMMISSIONERS. THE PORTION TO BE LEGALIZED IS ROUGH, Y FROM BE MODE STORE AT THE BOTTOM OF THE MILL TO THE NORTH - SOUTH CENTER, THE OF THE SOUTHCRST 5/4 OF SECTION & AND FROM THE MEST END OF PARISE STATES AND S

CALCULATED POINTS

POINT	Station	OFFSET FROM CL	NAPA MOBERS NAPA (195) STATE PLAME (INTERNATIONAL NORTHING	COORDINATES
 -	31+44,27 P.I.	0.00	667, 787.85	6, 627, 092, 59
59	35+13.76 P.T.	D. DĈ	667, 787, 24	6, 527, 423, 09
60	89+87.59 P.C.	0.00	867, 823.52	6, 627, 241, 75
6 1	27+70.18 P.I.	0.00	667, 949, 20	8, 627, 429, 97
82	24498.17 P.T.	0.00	668, 093.64	8, 627, 549, 74
63	21+86.03 P.R.C.	0.00	668, 096, 12	8, 627, 943, 12
64	18+14.01 P.C.	Q.00	588, 134, 69	8, 529, 286, 50
65	47+35,35 P.I.	0.00	869, 189, 95	8, 528, 344, 37
66	17+02,71 P.O.T.	30.00° RT.	666, 234, 28	8, 528, 343, 75
67	14+28.50 P.F.	0.00	R58, 374, 05	6, 629, 508.83
58	12+35.35 P.C.C.	0.00	666, 376, 36	8, 626, 733.79
59	10484,15 P.C.	8.00	568, 244.66	\$, 628, 804,64
76	8+41.84 P.T.	Ω, CD	558,009.14	8, 688, 861,62
75	5+37.89 P.C.	0.00	667, 5 07, 42	8. 628, 889, 65
72	4+76.36 P.2.	D.DO	587, \$48.0 6	8, 528, 895, 69
73	4+67,98 P.O.T.	0.00	667, 528, 35	6, 626, 899 -63
74	4+36.63 9.0.7.	30.00° LT.	667, 599, 50	6, 528, 875, 44
75	3+25.97 P.Q.T.	30.00° LT.	657, 492.76	8, 626, 500.11
76	2+30,89 P.O.T.	30,001 4.7	667, 400 . 24	6, 629, 921, 51
77	2+G3.88 P.I.	\$.00	567, 360,58	9, 529, 956, 64
78	(+97.15 P.O.T.	26.87° FT.	867, 376, 12	8, 829, 984, 19
79	5+35.40 P.Q.₹.	D. DĞ	667, 312, 38	8, 628, 962, 85
80	0+00,00 P.T.	0.00	587, 177. 4 1	6, 628, 974, 52
81	R/A	N/A	687. 11B.B1	2, 628, 909, 89
98	N/A	N/A	867, 378, 37	8, 629, D:D. 10
83	N/A	N/A	667, 496, 26	5, 629, 053 . 13
84	24498.17 P.T.	30.00° AT.	565, t18.99	8, 527, 633, 70
65	21+88.94 P.R.C.	30.08° 2°T.	586, 369, 61	8, 627, 927, 33
26	19+47.41 P.O.C.	30,00° LT.	869, 037, 56	8, 629, 184, 51

DEED RECORDS

- D": REEL 48, PAGES 113E 1140, RECORDED DECEMBER 15, 1978 DEDICATION DEED, DOWALD WILSON ROVER (REPRESENTATIVE, FRED L. HARTMAN ESTATE) TO LITY OF PILOT ROOK FOR PUBLIC STREET ATOM'S OF MAY
- 8-2 BOOK 145, PAGE 10, RECORDED DECEMBER 14, 1994 RIGHT OF MAY DEED, WAS, J. M. ROYER TO DMATTLEA COUNTY FOR ROAD 908A
- D-3 BOOK 148, PAGE 11, RECORDED DECEMBER 14, 1994 RIGHT OF MAY DEED, HENRY & MARGARET SCHULTZ TO UMATILLA COUNTY FOR ROAD SOBA
- D-4 INSTRUMENT NO. 2009-5650215, RECORDED SEPTEMBER 5, 2009
 EARGAIN & SALE DEED FOR ROAD RIGHT OF MAY: JAMES, EVELYN, & JERRY HATLEY TO
 UNATILLA COUNTY.
- D-9 INSTRUMENT NO. 2009-E550215, RECORDEC SEPTEMBER 8, 2009 GROER VACATING A PORTION OF COUNTY ROAD SORA AND RETURNING IT TO PROPERTY CHARGES

POROTAR CLOC

FISLO NOTES & PLAT FOR ROAD 817. DATED APRIL, 1907
FIELD NOTES, PLAT, AND FINAL ORDER FOR ROAD 872, DATED JUNE & JULY, 1909
DEEDS & ACCEPTANCE ORDER FOR ROAD 808A, DATED DECEMBER, 1934
ORDER VACATING ROADS 162, 872, AND 617 IN MOSINE ADDITION. DATED MAY 4, 1983

SUNVEY RECORDS

- R-1 PARTITION PLAT 2013-17 BY STEVE HADDOCK, &S 56298, FOR JIM HATLEY
- R-2 SURVEY NO. 09-139-B BY STEVE HADDOCK, LS 5629B, FOR JOM HATCEY.
- R-3 BOOK 8 PAGE 9 (MOLTKE'S ADDITION) SY F.B. HAYES, PE 197
- $\rm R\text{--}4$ SURVEY NO. P-058-B BY BILL, WELLS, 1S 1106. FOR THE D.PAYERS & THE CITY OF PILOT ROCK
- A-6 SURVEY NO. 9-848-8 BY WAYNE HARRIS, US 346, FOR MILOT ROCK LUMBER COMPANY
- SURVEY NO. 94-062-B BY BILL WELLS, 18 1106, FOR JOHN & LINUA WAITBECK
- -7 SURVEY NO. BR-127-B BY BILL WELLS, US 1105, FOR SON KUEHL
- -6 SURVEY NO. N-055-8 BY DAYE KAUMBEIN, IS 933, FOR ADDNEY BAIT!
- R-g PARTITION PLAT 1998-44 BY DAVE KRUMBEIN, US 933, FOR DIANA SRITT R-10 PARTITION PLAT 2000-39 BY DAVE KRUMBEIN, US 933, FOR DIANA BRITT
- A-S1 SURVEY NO. G-925-C BY BILL MELLS, LS 1906, FOR THE CITY OF PILOT ROCK
- A-12 SURVEY NO. 11-101-0 BY BODNEY LEWIS. US 2072, FOR FARMLAND FINANCIAL SERVICES
- B-13 SURVEY NO. 04-07G-8 BY STEVE HADDOCK, US 56298. FOR THE CLTY OF PILOT NOCK.
- PH-14 SURVEY NO. 03-265-C BY WAYNE HARRIS, LS 346, FOR REESER BRITT
- H-45 SURVEY NO. G-855-AX BY F.R. HAYES, PE 197, FOR THE CITY OF PILOT ROCK.



UMATELLA COUNTY PUBLIC MORKS DEPARTMENT 9420 MESTSATE PENDLETON, OR 41582 #HONE, (54!) 276-5424

SURVEY FOR THE LEGALIZATION OF A PORTION OF COUNTY ROAD NO. 1988 OCHRODO PLACE AND STOCK DRIVE ROAD LOCATED IN THE SOUTHEAST 1/4 OF SECTION 8 AND THE NORTHEAST 1/4 OF SECTION 17

> DATE OF SURVEY: OCTOBER, 2014 DRAWN BY M.P.K. & G.R.R. CHECKED BY G.R.R. SHEET 3 DF 4

RENEWS 12/31/2014

STOCK DRIVE ROAD LEGALIZATION SURVEY EXISTING CONDITIONS DETAIL SCALE | INCH = 100 FEET **ROAD DEEDED TO COUNTY IN 2009 AND** PORTION TO BE LEGALIZED IS OUTLINED **IN RED** PORTION OF ROAD 908A VACATED IN 2009 IS OUTLINED IN BLUE -road 408A THIS SURVEY ROAD 617 DESCRIPTION (FROM FIELD NOTES) "COMMENCING AT A POINT 30 W OF NW COR BLK NO 3 PILOT ROCK SET STONE 16 X 10 X 8 30 W OF INITIAL POINT MARKED R. 617 THENCE N 8 5 5 28 7.53 N 87 6 2.25 7.53 N 8 6 8 .82 16.35 N 20 6 9.20 25.65 N 12 6 3.30 37.05 N 8 6 3.30 37.05 N 8 7 7 13.52 50.57 NORTH 18.15 TO N E COR SEC 8 T 1 S R 32 E..." SECTION LINE-PORTIONS OF OLD ROADS 672 AND 908A **OUTLINED IN GREEN NO LONGER EXIST** NOTE: THE BLOCK 3 REFERRED TO IN THE ABOVE DESCRIPTION IS BLOCK 3 OF THE NORTH ADDITION. AFTER LEGALIZATION PER ORS 368.216 (4)(a) MOLTKE'S ADDITION ROAD 672 DESCRIPTION (FROM FINAL ORDER) "COMM AT A POINT IN THE NE1/4 OF THE NE1/4 SEC. 17 TP 1 S R 32 E W M NORTH 38 DEGREES EAST 200 FEET DISTANT FROM ANGLE NO. 2 OF COUNTY ROAD NO. 617 THENCE IN A NORTHWESTERLY AND A SOUTHWESTERLY DIRECTION ON THE MOST PRACTICAL ROUTE TO THE NW CORNER OF THE NE1/4 OF THE NE1/4 SAID SECTION 17, THENCE WEST ALONG SECTION LINE AS NEAR AS PRACTICAL BETWEEN SECTIONS 8 AND 17, 7 AND 18, TP 1 S R 32 E W M..." ROAD 672 DESCRIPTION (FROM FIELD NOTES) **CURRENTLY TRAVELED ROADS ARE** "COMMENCING AT A POINT IN THE NE1/4 OF NE1/4 SEC 17 T 1 S R 32 E W M N 38 DEGS E 200 FEET DIST FROM A NO. 2 OF ROAD NO. 617 SET POST N 25 DEG E 40 FROM INITIAL POINT MARKED R. 672 THENCE N 3 DEG W 8.00 CHAINS N 32 W 2.06 S SEC W 1.05 SEC W 1. **OUTLINED IN PINK** PORTIONS OF OLD ROADS 617 & 672 VACATED IN 1953 ARE OUTLINED IN **ORANGE** NOTE: ALL OF ROADS 617 AND 672 LYING WITHIN MOLTKE'S ADDITION WERE VACATED IN 1953. 33 DRAWN BY M.P.K. & G.R.R. CHECKED BY G.R.R. RENEWS 12/31/2014 SHEET 4 OF 4



